## **PROPOSED ACTION ROUTE** & simulation locations



Holy Cross Energy Gilman to Avon 115 kV Transmission Line					Visual Simulation Photo Points
Photo Point					January 15 & 24, 2019
Overhead					
Underground				Ν	
Image Source: DigitalGlobe© August 19, 2015 and August 9, 2016	0	1,000	2,000 feet	$\bigwedge$	File: 10117 Viz Points.mxd (WH) January 25, 2019

# SIMULATIONS - Bus Stop - East



#### Existing



# SIMULATIONS - Bus Stop - West



#### Existing



## SIMULATIONS - Gas - North



### Existing



# **SIMULATIONS -** Minturn Gateway South



#### Existing



# **SIMULATIONS -** Minturn Gateway East



#### Existing



## SIMULATIONS - Condos North



Existing



### **SIMULATIONS -** S Curves South



Existing



|\_\_\_\_

Proposed

\_\_\_\_

# **SIMULATIONS -** Transition




### Existing



Proposed

|\_\_\_\_

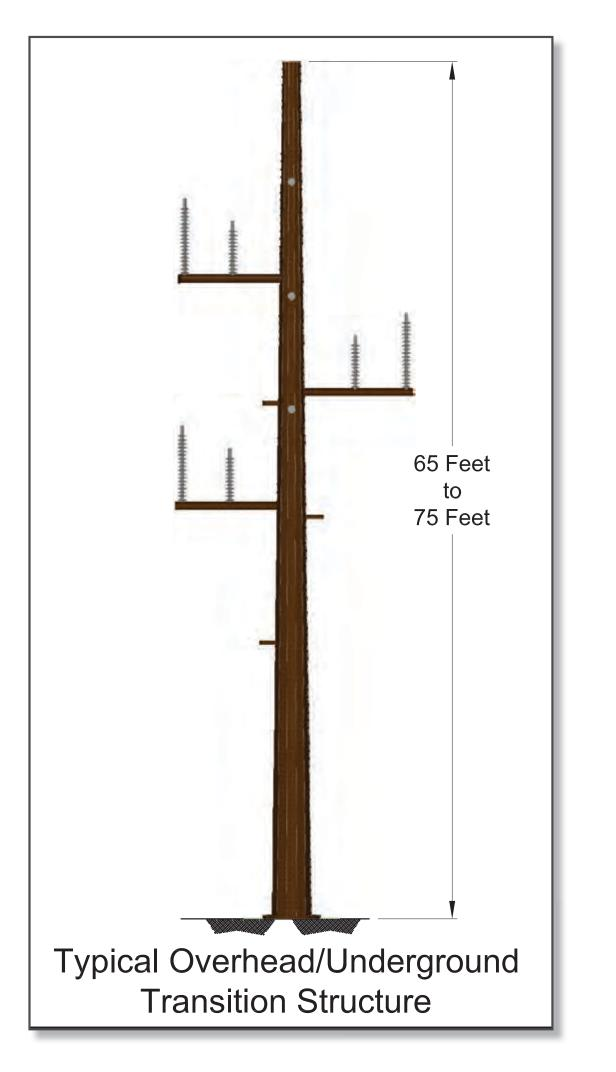
## PHYSICAL STRUCTURES





Rendering


In-the-field





Rendering

In-the-field



Rendering

In-the-field